

### Support for the East Riverfront Framework Plan provided by:





















# community driven framework

















## Strategy #1: Parks and Green Open Space

Complete an international riverfront that is inclusive and accessible to all Detroiters

## **Strategy #2:** Greenways

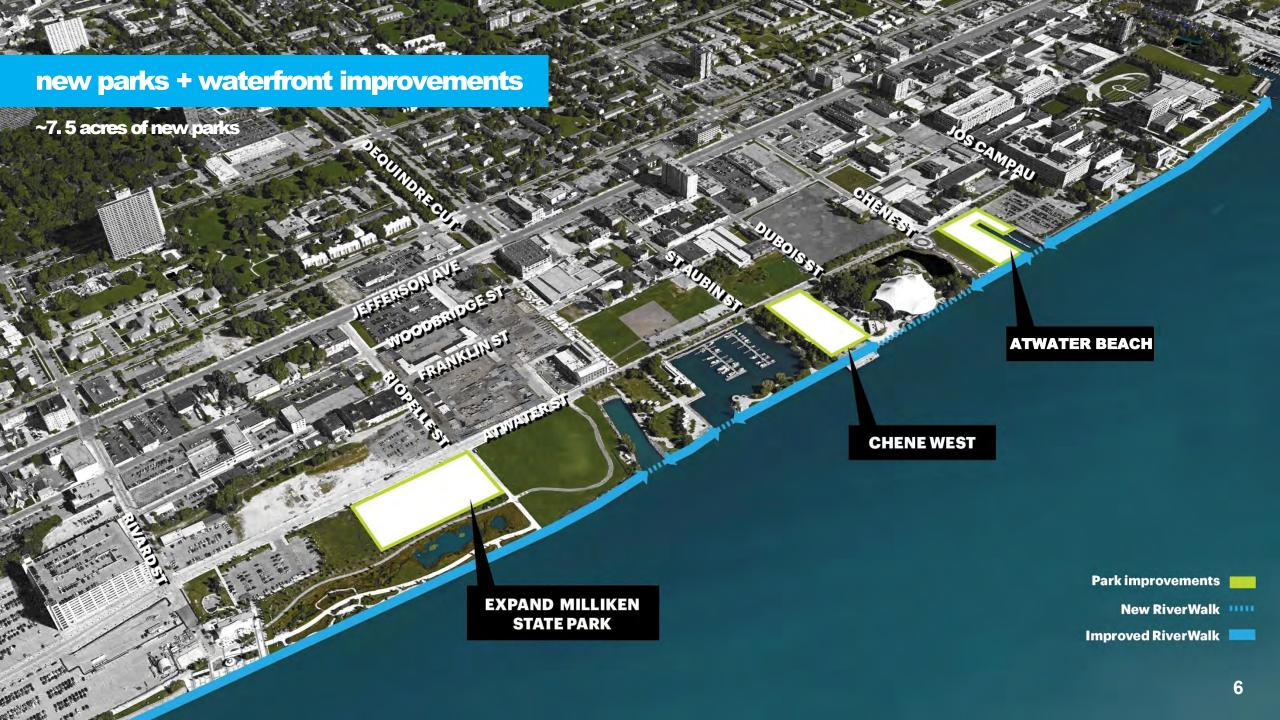
**Build safe and beautiful connections for residents to the Detroit Riverfront** 

## **Strategy #3:** Streetscapes

Enhance mobility and safety with sustainable street improvements

# **Strategy #4:** Development


Facilitate development among local businesses and property owners, while preserving the heritage of the Riverfront

































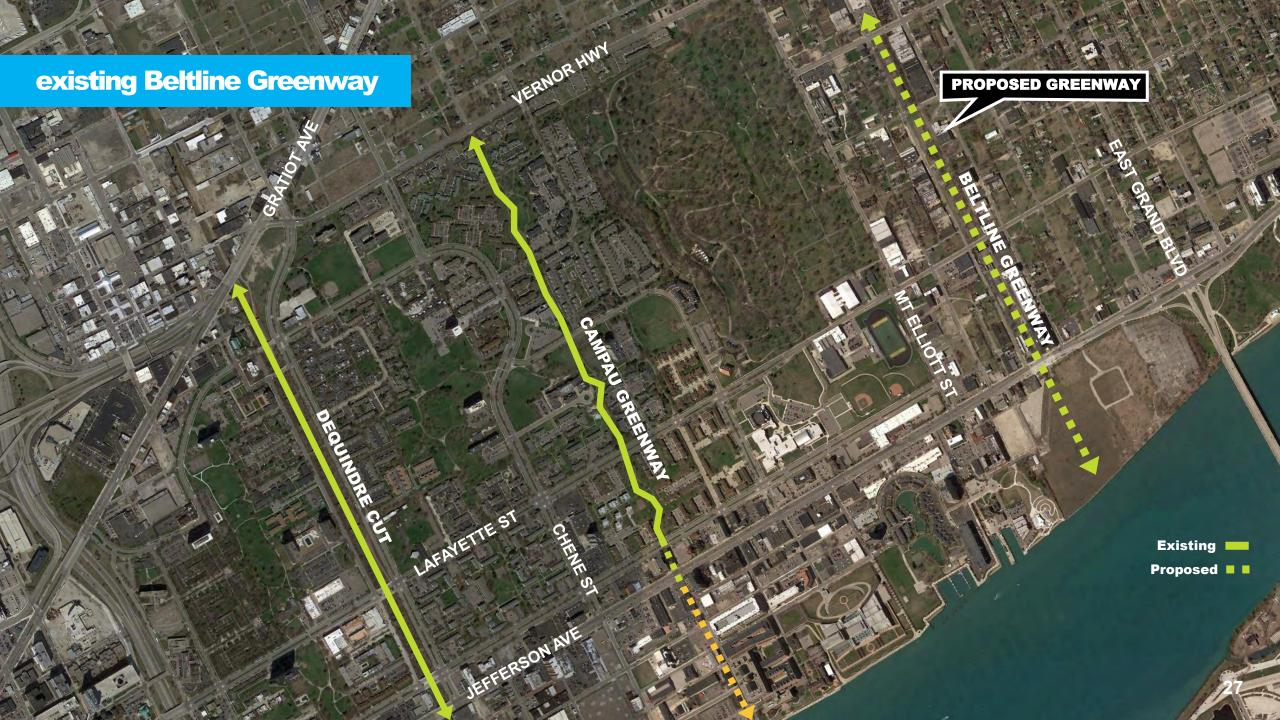
















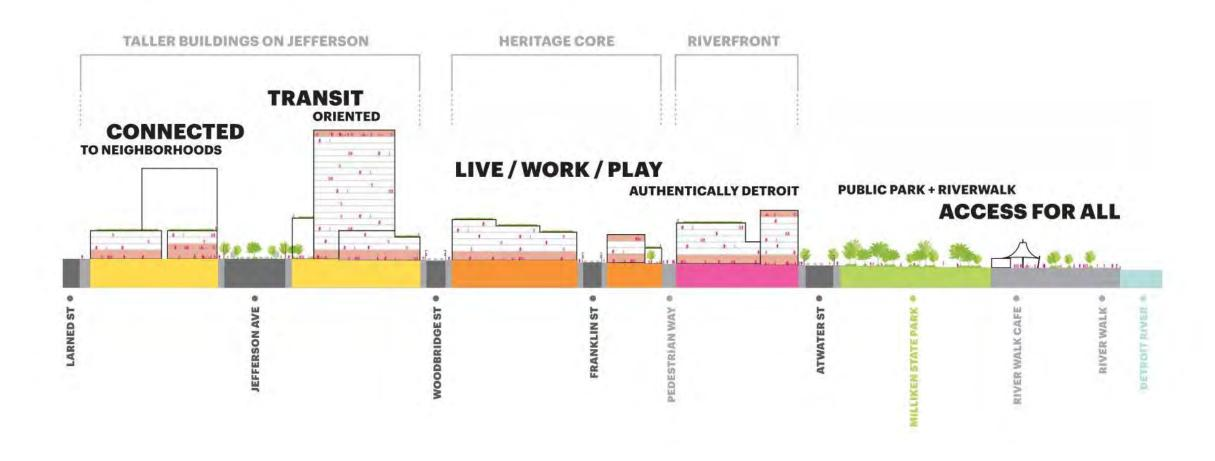






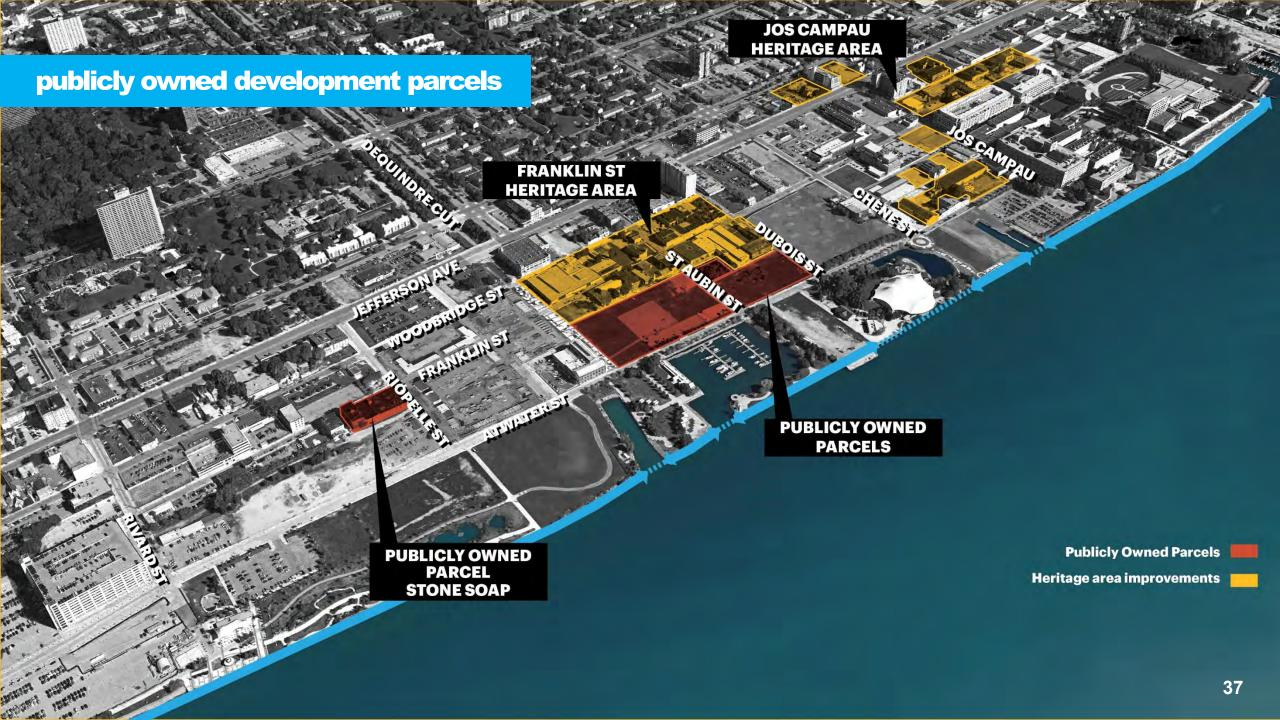


#### proposed East Riverfront Section

















### **Parks and Green Open Space**

- MDNR to expand Milliken Park. Residents and Stakeholders participate in planning meeting launching Summer 2017
- DRFC begins Uniroyal and Coast Guard RiverWalk Expansion in Fall 2017
- DRFC unveils Atwater Beach Summer 2018

#### **Greenways**

- Beltline Greenway construction begins in Spring 2018
- Campau Greenway improvements begin in Spring 2019

### **Streetscapes**

- Jefferson Avenue complete street improvements begin Fall 2017
- Jos Campau streetscape begin Spring 2018

### **Development**

- RFP for Stone Soap Spring 2017
- RFP for Atwater Parcels in Summer 2017
- RFP for Brodhead Armory Fall 2017
- DEGC outreach and support for East Riverfront property and business owners
- Abatement District and Zoning improvements presented to City Council Spring 2017

